

The "ALL INCLUSIVE" Visitors Map & Guide



WHENEVER YOU SEE , CLICK ON IT FOR THE WEBLINK
WHENEVER YOU SEE , CLICK TO FIND THE LOCATION AND DIRECTIONS
WITHIN THE COPY ALL LINKS ARE UNDERLINED

DETAILED MAPS COMPREHENSIVE VISITORS GUIDE DINING GUIDE

SHOP · DINE · FXPIORF · FNIOT

WWW.ALLABOUTKAUAI.COM

KAUATOVISITORS GUIDE



Welcome to the lush, beautiful island of Kaua'i, often referred to as "The Garden Island"

LANDMARKS, ATTRACTIONS AND POINTS OF INTEREST:



Elegant, majestic, rugged, lush, secluded, stunning, quaint.



Haena

A tropical paradise awaits you at the end of Hwy 56.

Ha'ena Beach Park aka Maniniholo Beach. (Named after the fish) A favorite spot for



camping. A county permit is required.

Ha'ena (Red Hot)State Park

Ke'e Beach and Reef, Waikanaloa and Waikapala'e Wet Caves, the Kalalau Trailhead, and ceremonial Heiau sites.

kalalua Trail

This world renowned trail begins at **Ke'e Beach**, follows the **Na Pali coastline** down to
the **Hanakapi'ai Valley** and the magnificent **Hanakapi'ai Beach** on to the trails end to **Hanakapi'ai Falls**. The 8 mile hike can be
difficult, and sometimes treacherous.

Ke'e Beach

A beautiful lagoon for swimming and snorkeling. Walk a little beyond the beach to catch glimpses of the Na Pali Coastline. Look back at the mountains for a view of Makana Peak, aka Bali Hai from the movie.

Limahuli Garden (National Tropical Botanical Garden)

learn about ancient Hawaiian plants amongst rock terraces built over 1,000 years ago.

Maniniholo Dry Cave and Waiokapala'e Wet Cave

Across from **Ha'ena Beach Park**. Exposed lava tubes from thousands of years ago resulted in the formation of these magnificent caves. The **Maniniholo Cave** is often tied to the legendary Menuhune people.

Tunnels Beach

Most probably the best spot to snorkel and scuba on Kauai.

Wainiha Beach Park

Great place to take sunrise and sunset walks on the beach.

Hanalei


Wonderful shops, galleries, restaurants, and some the best surfing in all of Hawaii. Visit **Wai'oli Mission House**. listed on the National Register of Historic Places.

Hanalei Bay

This magnificent two-mile crescent shaped beach attracts surfers worldwide. Exercise extreme caution, especially during the winter months.

<u>Historic Hanalei Road</u> (Highway 560)

A lookout just before the road drops down into **Hanalei Valley** gives an amazing panorama of the **Hanalei Taro Fields** against a mountainous backdrop. The next 10 miles takes you through **Hanalei** and **Hanalei Beach**, and on to **Ke'e Beach**.



Kalihiwai


Between **Kilauea** to the East and **Princeville** to the West

Kalihiwai Bay and beach

Take the **first Kalihiwai Road** just west of **Kilauiea** to **Secret Beach**, **Secret Lava Pools**(hiking required), and **Unnamed Twin Falls**. The **second Kalihiwai Road**, connects to **Anini Road** leading to **Anini Beach**. Protected by one of Hawaii's largest reefs, **Anini** is one of the most safest swimming beaches on the **North Shore**. Also very popular for windsurfing.

Kilauea

Kilauea, once a thriving sugarcane plantation complete with train to haul the cane, and a village with its historic stone houses, is now the gateway to the lighthouse and wildlife refuge. Slightly east lie the secluded beaches of Waiakalua, Pila'a and Larsens, all of which need walking to.



Kilauea Point National Wildlife Refuge/ Daniel K. Inouye Kilauea Lighthouse

Several species of seabirds can be seen here, including Iwa Birds, the Red-Footed Booby, the Laysan Albatross, and the Hawaiian State Bird, the Hawaiian Nene Goose. On the brink of extinction during the 1950s, the Hawaiian Nene Goose is now estimated to be around 1300 throughout Hawaii with at least half the population on Kaua'i. There is a gift shop and historical center located in the lighthouse, built in 1913 and boasting the largest "Clamshell lens" in existence. This landmark also serves as the northernmost point of the main group of Hawaiian Islands. Directly opposite the lighthouse lies Moku'ae'ae Island, a bird sanchiaru

Na 'Aina Kai Botanical Garden


Created by the first wife of the late Charles Schultz (Peanuts fame). Amazing sculptures placed throughout the 240 acre garden. Call for tour times.

Moloa'a (Matted Roots)

Between Kilauea and Anahola.


Moloa'a Bay/Beach.

Gilligan's Island fame. Secluded, horseshoe shaped bay is good for snorkeling. Stay within the two points.



Na Pali Coast

Rises up over 4,000 feet in 1/2 a mile.
Spectacular, rugged, and isolated. Best seen from the sea, air, and for the adventurous, by land. The coast stretches for 15 miles, between Ha'ena State Park and Polihali State Park. Explore spectacular cliffs, shoreline, and sea caves by guided kayak tours during the summer months. Cruises available year-round. Fixed wing and helicopter tours show off the hidden valleys. An 11 mile trail cuts across five valleys leading down to the beach.



Na Pali Coast State Park

Only partly accessible by hiking the **Kalalau Trail** or by year round cruises or sea kayaks during the summer months.

Princeville

Named after Hawaiian Prince Albert, the 2 year old son of King Kamehameha IV. Ka Haku Road leads to Hideaways Beach. Punahele Road leads to Queens Bath if accessible. Both are considered very dangerous for swimming.

Wainiha

Part of the **Hanalei** district.

Wainiha Bay


Slightly west of **Hanalei Bay** lies **Kahalahala Beach** and a little further west lies **Lumaha'i Beach**, made famous from the filming of the

EAST SHORE/ROYAL COCONUT COAST

Named for the once thriving **coconut groves**.

<u>Anahola</u>

Look north for a view of **Kalalea Mountain** aka King Kong's Profile.



Overnight camping allowed. One of Kauai's safest beaches to enjoy.

Donkey Beach aka Kumukumu Beach aka Paliku Beach

15 minute walk. Perfect for sunbathing, but not good for swimming. Pick up the paved Eastside Trail running all the way down through Kapa'a and on to Waipouli.



Hanama'ulu (Tired Bau)

Ancient birthplace of King Kawelo, one of the Kauai 'an kings.

Hanama'ulu Bay

Hanama'ulu Beach Park. Popular with locals for swimming, picnicking, and fresh water fishing.(The Hanama'ulu River flows into the mouth of the Lagoon).

Ahukini Pier Recreation State Park. Ahukini Landing.

Kauai's first commercial seaport. Swimming prohibited. Excellent fishing.

Kapaa & Wailua

Kapa'a is a mecca for shopping, dining, oceanfront accommodations, and getting on the Coastal Pathwau, Wailua and the Wailua River Area was the first Hawaiian landing site by the ancient Tahitians. Heaiu structures built by these ancient Hawaiians for religious rituals and purposes dot the area. Seven of these lie between the mouth of the Wailua River, and Mount Wai'ale'ale. Within a few feet from the Holoholoku Heaiu, lie the Birthstones, one to support the back, and the other for leg placement during childbirth. It was decreed that all kings of Kauai were to be born here.

Fern Grotto

Boat tours, kayaking and canoeing take you up the Wailua River to this natural lava rock grotto, once reserved exclusively for Hawaiian royalty.



Fuji Beach aka Baby Beach

A great place for kids to swim and explore the tide pools.

Ho'opi'i Falls Trail

A short 2 mile hike to 2 waterfalls. The first waterfall is popular for cliff jumping. The second waterfall is recognizable from the Jurassic Park movie. The trail tends to be muddy and slippery.



Kapa'a **Beach Park**

Easy beach access and parking. Good for walking, biking, and fishing. Swimming not recommended during winter months.

Kealia Lookout.

Great ocean views

with Kealia Beach on one side and Coconut Coast to the East. Perfect for whale spotting during their winter migration.

Kealia Beach Park.

Popular for boogie boarding, and body surfing during the summer months. Exercise caution with the big surf during winter.

Lihu'e-Koloa Forest Reserve(above Wailua)

Access to the Na Ala Hele Trails. Rough roads. Public hunting of "mammals only" permitted. Keahua Arboretum features 30 acres of forest, streams, meadows and pools. Popular hiking, biking, horseback riding and picnicking. Pick up the Kuilau Ridge Trail. Easy hike with spectacular views of Mount Waialeale.

Ludgate Beach Park

Two sandy beaches with lava rock enclosed pools make it ideal for swimming and wading, especially for toddlers and young kids. The Kamalani Kai Bridge (Playground) is perfect for kids.

Nonou Forest Reserve

3 popular hiking trails. Nonou Trail East. Nonou Trail West, and Kuamo'o-Nonou Trail.

Nukoli'i Beach

A beautiful 2 mile beach behind the Wailua Golf Course makes it the longest beach on Kauai's East Coast. Swimming conditions are



'Opaeka'a Falls

Follow Kuamo'o Road. one of the most spectacular falls on Kaua'i.

Sleeping Giant

Legend has it that a giant by the name of Kanaka Nunui Moe, after carrying rocks from Polihale, and timber from Koke'e to help build a temple, was honored by Nunui Village with a feast. After eating copious amounts of bananas, the giant became sleepy, and lay down to rest, and never woke up. Popular hikes offer spectacular views. Can uou see the "Sleeping Giant."



Wailua Bay/Wailua Beach

Waipouli Beach and Waipouli Beach Park. A popular fishing spot for locals.

Wailua Falls

Take Ma'alo Road to these world famous falls.

Wailua Municipal Golf Course Rated as one of Hawaii's top 15 golf courses.

Wailua River State Park.

The Wailua River is thought to be the original Hawaiian Islands landing spot by the Tahitians(circa 1,000 AD), and was home to Ali'i (royalty). **Heiau** (temple) remains can be found throughout the area, with many archeological remains of sacred sites still in existence. The Wailua River is the onlu navigable river in all of Hawaii. Take a kayak just two miles upriver, hike for another mile and you will discover a beautiful 125 foot waterfall and pool that you can swim in. Kauak and canoe rentals are available at the Wailua Marina. Also located on this 30 acre botanical and cultural garden is Smiths Tropical Paradise which hosts one of the most popular Luau's on the island.

Lihue & Kalapaki

Lihue is Kauai county's government seat and main center for commerce and industry. Most traffic comes in and out through the Lihue Airport. Nawiliwili Harbor caters to the cruise ship industru.

Alekoko Fish Pond, aka Menuhune Fishpond.

Lookout located just off Nawiliwili Road, and adjacent to the **Hule'ia Stream**. Legend has it that over 1,000 years ago, a tribe of "Small People" built the pond in just one night by forming a human chain 25 miles long to



pass along the stones used to complete the project. A gate constructed at the inlet allowed the fish to enter but not exit. After feeding and fattening, the fish were then harvested. The Menuhune are considered to be the original "Native Hawaiians" who travelled from the Marquesas Islands circa

Grove Farm Homestead Museum.

The former home of the prominent George N. Wilcox, and his descendents. Tours available Mondays, Wednesdays, and Thursdays. Reservations required.

Hule'ia National Wildlife Refuge

Nestled alongside the **Hule'ia Stream** as it flows into the Boat Harbor and Nawiliwili Bay.

Kalapaki Bau

Kalapaki Beach. Ideal for bathing, beginner surfers and Boogie boarders. Good selection of bars and restaurants



Kaua'i Museum.

Featuring a wonderful collection of vintage photographs.

Kilohana Plantation.

A beautifully restored 16,000 sq.ft mansion built in the early 1900s. A great place to shop and dine. Take a train ride through the 36 acre grounds. Sample rum from Kauai's first and onlu commercial distiller.



Nawiliwili State Boat Harbor and Niumalu Beach Park. The harbor caters to the cruise ships industry.

Running Waters Beach/Ninini Point Lighthouse (Nawiliwili



Harbor Lighthouse)/ Kaua'i **Lagoons Golf** Course

If accessible the top of the 86 foot lighthouse offers a spectacular view

KAUAT VISITORS GUIDE

SOUTH SHORE

Beautiful beaches, sunsets, plenty of sunshine, spectacular resorts, eclectic towns, the best snorkeling on Kauai, and lush botanical gardens.



Ele'ele

Hawaii is the only state in the nation producing coffee, which started as early as 1813. Tour **Kauai Company's** estate and taste their exclusive coffee's.

Glass Beach at Port Allen

Excellent for collectors of **"Sea Glass"** and beachcombing.




Port Allen Harbor

Most **Na Pali Coast** excursions launch from here. Also known for its great diving, snorkeling, sailing, whale watching, and especially for sport fishing.

Hanapepe (Kaua'i's Biggest Little Town)

Originally founded by Chinese rice farmers in the 1800s and best known for its salt making. Now better known for its' lively **Friday Night Art Walk**.



Hanapepe Bay (Crushed Bay)
In all probability resulting from a series of landslides.

Kaluapuhi Beach

Midway between Hanapepe and Waimea

Port Allen Airport

Primarily used for scenic helicopter tours, ultralight aircraft, and skydiving activities.

Salt Pond Beach Park

Still making salt from seawater today. The reef provides good swimming year-round.

Kalaheo

This quaint town is home of the **Kaua'i Kookie Company**.

kalalau Lookout

Spectacular views into the **Kalalau Valley**. 4,000 ft. elevation looking into the 2 mile wide canyon. Recognize valleys from movies such as the original **"King Kong"** and **"Jurassic Park."**



Kukuiolono Park.

A delightful combination of a **Japanese Garden**, golf course, and spectacular views.

The National Tropical Botanical Gardens HQ.

Featuring a **herbarium** and a research center which has the largest collection of **Hawaiian** and **Marquesan plants** in the world.

Koloa

Old Koloa Town. The site of kauai's first sugar plantation, established in 1835. now offers an eclectic mix of shops and businesses. Discover the site of the old sugar mill. Drive, bike or hike the Koloa Heritage Trail encompassing Kihahouna Heiau, Koloa Jodo Mission, Kuhio Park, Makawehi and Pa'a Dunes, Moir Gardens, Prince Kuhio Park, Pu'uwanawana Volcanic Cone, Spouting Horn, and the Sugar Monument.



Maluhia Road.

AKA the "Tunnel of Trees." A lovely serene side road approach to Koloa and Po'ipu.



Poipu

A very popular tourist destination with lots of upscale hotels, resorts, shopping, dining and recreation opportunities.



Ha'ula Beach

Lithified dunes and **sea cliffs** make this a special place. Behind the beach are the highest sand dunes on the **South Shore**. Not suitable for swimming.

Kiahuna Golf Course.

18 hole course designed by Robert Trent Jones 11.

Koloa Landing.

Originally served as Kauai's main port. A popular spot for snorkeling and scuba diving.

Kukui'ula Bau

Kukui'ulu Small Boat Harbor/County Park.



Lawai Beach.

A popular spot for snorkeling

Maha'ulepu Beach

With its magnificent sandstone cliffs, the area from **Maha'ulepu** to **Shipwreck Beach** is perfect for hiking, biking, horseback riding, windsurfing, snorkeling, and fishing.

Maha'ulepu Heritage Coast Trail. (3.5 miles).

Originating from the **Grand Hyatt Resort**, this popular heritage hiking trail follows the shoreline through one of the finest ancient **Hawaiian cultural sites**. You'll see petroglyphs, sand dunes, and a fossil cave. Lookout for the **Humpback Whales** between December and April.

Makahu'ena Point

Marks the **Southernmost Point of Kauai**. A favorite spot for whale watching during the winter months.



Moir Gardens

Featuring cacti and orchids.

National Tropical Botanical Gardens

Directly across from "Spouting Horn," these 252 acres feature the 100 acre Allerton Garden, and the 152 acre McBryde Garden. Well worth taking the 3 hour guided tour.



Poi'pu Beach Park.

The most popular beach on the **South Shore**. Snorkeling, swimming, surfing and sunbathing. Don't be surprised if your neighbor happens to be an endangered Hawaiian Monk Seal sunning itself. If so, please keep a safe distance. **Brenneck's Beach** is popular for bodysurfing.

Prince Kuhio Park

Contains the well preserved **Ho'ai Heiu**, and monument to **Prince Kuhio**, the last designated heir to the Hawaiian throne.

Shipwreck Beach\Keonelaoa Bay

In front of the **Grand Hyatt in Poipu**. A favorite for surfers, body surfers, and boogie boarders, even though the big surf makes it dangerous.

Spouting Horn Beach Park.

A popular attraction, **Spouting Horn** is created from the wave action that forces the water up and through a hole in the lava rock shelf.



WEST SHORE

It's all here. Some of the most spectacular, dramatic views you will experience in all of Hawaii. Steeped in history (Captain Cooks Landing Place), and miles and miles of beaches. Generally speaking, it's normally drier and warmer here.



KAUAI DINING GUIDE

RECOMMENDED RESTAURANTS, DINING, AND LIBATION OPTIONS

NORTH SHORE

1. THE BASQUE MARKET - 1. THE BASQUE MARKET - 608 W. GROVE ST. LOCATED IN THE HISTORIC BASQUE BLOCK. So much more than a market. Aside from their wide selection of specialty items, your dining options are amazing. Serving Lunch and Dinner, Monday through Saturday. Happy hour is on weekdays from 4-6pm, except during "1st Thursday." PH.208-433-1208. www.thebasquemarket.com. Downtown Map H-4.

2. BONEFISH GRILL - 855 W. BROAD STR, BOISE. BODO DISTRICT, DOWNTOWN. Enjoy a fine dining experience in a "Family Friendly" restaurant. Open for lunch and dinner. They have a full service bar. Their hand crafted cocktails are amazing. "Late Night Happy Hour"

is every day from 9pm till close. PH. 208-433-1234. www.bonefishgrill. com. **Downtown Map F-6.**

3. CHANDLERS - 981 WEST GROVE ST., BOISE. LOCATED AT HOTEL 43. Chandlers Steakhouse in Downtown Boise is the perfect choice if you want to have the finest dining experience in Boise. They serve the best steak, seafood, wines, and cocktails, along with live jazz entertainment. PH. 208-383-4300. www.chandlersboise.com. Downtown Map F-5.

EAST SHORE/ ROYAL COCONUT COAST

4. COTTONWOOD GRILLE - 9TH & RIVER. DOWNTOWN BOISE, ON THE RIVER. Whether you're celebrating a milestone birthday or the end of

another workday, come to Cottonwood Grille. We make it easy to savor the moment with handcrafted cocktails, an impressive wine list, and classically delicious meals. Stop by and see us at the corner of 9th and river . Always good. Always Cottonwood. PH. 208-333-9800. www.cottonwoodgrill.com. Downtown Map F-9.

5. DOUBLE TAP PUB - 409 S. 8TH. STR. BODO. DOWNTOWN. Looking for a great Sports Pub, Downtown, with a relaxed atmosphere. Look no further. Very popular among veterans and soccer/football fans. Great selection of beer on tap, but it's our food that brings you back. Great Appetizers & Munchies. Awesome Burgers & Cold Cuts. PH. 208-364-7800. www.doubletappub.com. Downtown Map G-6.

6. THE FLICKS/RICKS CAFÉ AMERICAIN - 646 FULTON ST. DOWNTOWN BOISE. We named our Cafe' after the club in the movie Casablanca. We serve a nice selection of hot entrees, snacks and deserts, wine and beer, and full espresso bar. Dinner and a Movie. The perfect combination. Mon.-Thurs. 4pm to 9.30pm. Fri.-Sun. Noon-9.30pm. PH. 208-342-4222. www.theflicksboise.com. Downtown Map H-7.

7. FLYING M COFFEE - 500 W. IDAHO ST. DOWNTOWN BOISE. A local favorite since 1992, Flying M prides itself in its selection of "House-roasted coffee, scratch-made postries, and off-beat gifts. They have a great selection of pastries and food items prepared especially to pair with your coffee or extensive beverage selection. PH. 208-345-4320. www.flyingMcoffee.com. **Downtown Map 1-3.**

8. GOLDY'S BREAKFAST BISTRO - 108 S. CAPITOL BLVD. DOWNTOWN BOISE. One of Bon Appétit magazine's "America's Top-Ten Breakfast Restaurants," is right here in Boise. Breakfast 6:30am to 2:pm weekends, and 7:30am to 2:pm weekends. Lunch 11:am to 2:pm. Goldy's is definitely your "Go To" restaurant for breakfast or lunch during your visit. PH. 208-345-4100. www. goldysbreakfastbistro.com. Downtown Map H-4.

9. HISTORIC OLD BOISE - 6TH & MAIN, DOWNTOWN BOISE. Dining, shopping, and nightlife, it's all here in Historic Old Boise. Some of Downtown Boise's best restaurants, bars and lounges can be found in the Old Boise District. www.oldboise.com. Downtown Map 1-3.

SOUTH SHORE

10. MERAKI GREEK STREET FOOD - 345 SOUTH 8TH. STR. DOWNTOWN BOISE. If you're looking for an authentic Greek Gyro, and some of the best Greek food in the entire Boise Valley, you have to stop by Meraki's . Happy Hour is daily from 2-5pm. \$2 off local draft beer & wine. and 20% off appetizers. PH. 208-639-1693.



www.merakigsf.com. Downtown Map G-6.

11. RUTH'S CHRIS STEAK HOUSE - DOWNTOWN BOISE, 8TH & MAIN. Specializing in custom-aged USDA Prime Midwestern Beef. Simply put, "This Is How It's Done." Their reputation precedes them and Ruth's Chris Downtown Boise simply lives up to that reputation. PH. 208-426-8000. www.ruthschrisprime.com/boise. Downtown Map G-3.

12. SOLID GRILL & BAR - 405 S. 8TH ST. DOWNTOWN BOISE. Local Food, Local Beer, Local People. There is virtually something for every taste on their extensive and changing menu. Great prices, great portions, and the quality of the food is second to none. One of the best daily happy hours in Boise. Half price on draft beers, wines, & well drinks 4-6pm &10pm-Midnight. Here's a great tip. For the late night diners, their kitchen stays open till 2am on Frid.-Sat. PH. 208-345-6620. www.solidboise.com. Downtown Map G-6.

13. t a s s o - 401 S. TH. STR. BODO. DOWNTOWN BOISE. What a great find. Everything is made from scratch. All of the meats are "House-Cured." Ham, Pastrami, Roast beef, Turkey, Pork, Smoked Brisket. You are in for a treat with their globally inspired flavors. Happy Hour is daily from 4pm. till close. PH. 208-336-2555. www. tassoboise.com. Downtown Map G-6.

WEST SHORE

1. ADDIES RESTAURANT - 1221 W. BOISE AVE. One of Boise's best breakfast restaurants. Discover why Addies is a local favorite. Good Food. Fast Service. Healthy Portions. Relax with one of their delicious comfort breakfast or lunch options. Breakfast & lunch served all day, every day. Addies also serve Beer , Wine , Mimosas, and Bloody Marys. Dinner service with nightly specials and extended hours are coming soon. PH. 208-388-1198. www. addiesboise.com. Boise Valley Map L-8.

2. CHATEAU RESTAURANT - 176 S. ROSEBUD LANE, EAGLE, IDAHO. Your trip to the Boise Valley would not be complete without a visit to the Chateau Restaurant, located in the magnificent Chateau Des Fleurs. Share a unique meal with loved ones or celebrate your special occasion in style. Afternoon Tea..Wednesdays 1:00pm-3:00pm. Dinner.. Tues.-Thurs. 5:00pm to 9:00pm. Frid. & Sat. 5:00pm to 10pm. Lunch..Fri. & Sat. 11:30am to 2:30pm. PH. 208-939-7700. www.chateaueagle.com. Boise Valley Map C-1.

3. CRESCENT "NO LAWYERS" BAR/GRILL - 5500 W. FRANKLIN RD. BOISE. Locally owned for over 35 years. Boise's premier sports bar & grill, is most often voted "Best Sports Bar.". The Crescent is "Family

Friendly," and offer excellent specials on a daily basis. They are open 7 days a week and feature 2 happy hours. 3-6pm and 9-10pm. One of the few places in town that offer free pool. PH. 208-322-9856. www.sportsbarboise. com. Boise Valley Map J-7

4. LING & LOUIE'S ASIAN BAR AND GRILL - 3210 E. LOUISE DRIVE, MERIDIAN. Join us in Meridian , Idaho for Treasure Valley's best Asian restaurant experience. Not one...but three "Happy Hours." Mon - Frid. 3pm to 6pm. and 9pm till close. Saturday and Sunday - 11am-6pm. PH. 208-888-5000. www.lingandlouies.com. Boise Valley Map E-7.

5. MAZZAH MEDITERRANEAN
GRILL - TWO LOCATIONS. 1772
W. STATE ST. BOISE AND 404 E.
PARKCENTER BLVD. BOISE. Mazzah
is definitely a local favorite. It's
no surprise that Mazzah has been
voted "BEST MEDITERRANEAN
RESTAURANT FOR 11 YEARS

RUNNING. You can order online. PH. STATE STR. 208-333-2566 and PARKCENTER 208-333-2223. www.mazzahboise.com. Boise Valley Map, State Str. L-6, and Parkcenter M-7.

6. tres bonne CUISINE - 6555 OVERLAND RD. BOISE. (NEXT TO THE PEDESTRIAN OVERPASS). Easily the best restaurant in Boise specializing in European Style Ethnic Dinners (Friday & Saturday). Hungarian, American, Austrian, Polish, German, and more. They also have an exceptional store attached with imported wine & beer. You can also shop for European delicacies hard to find anywhere else while you dine. Really unique to Boise and a true gem in the Treasure Valley. Open Tues.-Thurs. 9am to 4pm. Frid. & Sat. 10am to 8pm. Closed Sun. & Mon. PH. 208-658-1364. www.tresbonnecuisine.com. Boise Valley Map 1-8.

7. WESTSIDE DRIVE IN - TWO LOCATIONS. 1939 W. STATE STR. BOISE AND 1113 PARKCENTER BLVD. BOISE. The Westside Drive In is an absolute Boise icon, known for its great food and prices. Now celebrating its 62 years, the Westside has been featured on "Diners, Drive-Ins and Dives" on the Food Network, and quite simply, the way a drive-in ought to be. Consistently voted "Best Drive In Restaurant" year after year. PH. STATE STR. 208-342-2957, and PARKCENTER 208-424-0000. www.westsidedrivein.com. Boise Valley Map, State Str. K-6, and Parkcenter M-8.

8. THE VILLAGE AT MERIDIAN - LOCATED AT THE CORNER OF



